

Created using **RPAS Wilco**®

Operation Name:

Pilot Name:

Pilot Certificate:

Flight Start:

Flight End:

Flight Area (Latitude):

Flight Area (Longitude):

Altitude - Radius:

Airspace:

FIR - Contact:

Weather:

Mission 01-27-2023

January 27, 2023 3:42 PM

January 27, 2023 5:42 PM

53° 14' 57.14" N (53.249)

105° 25' 2.77" W (-105.417)

Alt: 600 ft - Rad: 926.0 m (0.5 nm)

UNCONTROLLED

CZWG - 204-983-8338

-15.6 Celsius - Snow, Partially cloudy

Please ensure you received all required authorizations prior to flight.

Disclaimer

This Site Survey was created using RPAS wilco by AIM Robotics. The flight plan contained is intended only for RPAS flights on the date/time and location specified. The user accepts all responsibility for the accuracy and completeness of the information contained.

For the complete Terms & Conditions, see

https://rpaswilco.com/#/tnc

Included |

Site Survey

Obstacles (if available)

Nearby Aerodromes

Canadian Aviation Regulations

GFA

Aerodrome Supplements

METAR & TAF (if available)

NOTAMs

CFS



Flight Map



MAP Details

		Latitude	Longitude
×	MODEL	53° 14' 57.14" N (53.249)	105° 25' 2.77" W (-105.417)
	Pilot	53° 15' 0.74" N (53.2502)	105° 25' 6.37" W (-105.4184)



Airspace Classification



Overlying Airspaces

Class	Name	Floor	Ceiling
В	Prince Albert, SK CAE	12500MSL	18000MSL
В	Prince Albert , SK TA	12500MSL	18000MSL
E	Prince Albert , SK TA	700AGL	12500MSL
E	Prince Albert, SK CAE	2200AGL	12500MSL
В	Prince Albert, SK CAE	12500MSL	18000MSL
E	V328 Airway	2200AGL	12500MSL
В	V328 Airway	12500MSL	18000MSL

Nearest Aerodromes & Distance from Operation

PRINCE ALBERT (GLASS FIELD) (CYPA	AERODROME Cert)	Lat: 53.214 Long:	105.673 17.455 KM 9.42 NM
PRINCE ALBERT (FIRE CENTRE) (CAL6	HELIPORT Reg)	Lat: 53.229 Long:	105.756 22.642 KM 12.23 NM
BIRCH HILLS (CJD3 AERODROME Reg))	Lat: 52.991 Long:	105.444 28.766 KM 15.53 NM
PRINCE ALBERT (VICTORIA HOSP) (CPV3	HELIPORT Cert)	Lat: 53.19 Long:	105.783 25.213 KM 13.61 NM

Weather Information for Mission Day

Summary: Partly cloudy throughout the day with morning snow.

Condition	Temperature	Feels Like	Precipitation	Visibility	Cloud Coverage	Wind Speed	Humidity
Snow, Partially cloudy	15.6 Celsius	24.6 Celsius	100.0 %	21.1 Km	81.3 %	27.1 kph	69.4 %

Canadian Aviation Regulations

Division III — General Operating and Flight Rules

For full listing please visit https://laws-lois.justice.gc.ca/eng/regulations/SOR-96-433/FullText.html#s-901.27

Visual Line-of-sight

- 901.11 (1) Subject to subsection (2) no pilot shall operate a remotely piloted aircraft system unless the pilot or a visual observer has the aircraft in visual line-of-sight at all times during flight.
- (2) A pilot may operate a remotely piloted aircraft system without the pilot or a visual observer having the aircraft in visual line-of-sight if the operation is conducted in accordance with a special flight operations certificate RPAS issued under section 903.03.

Procedures

- 901.23 (1) No pilot shall operate a remotely piloted aircraft system unless the following procedures are established:
 - O (a) normal operating procedures, including pre-flight, take-off, launch, approach, landing and recovery procedures; and
 - O (b) emergency procedures, including with respect to
 - (i) a control station failure,
 - (ii) an equipment failure.
 - (iii) a failure of the remotely piloted aircraft,
 - (iv) a loss of the command and control link,
 - (v) a fly-away, and
 - (vi) flight termination.
- (2) If the manufacturer of the remotely piloted aircraft system provides instructions with respect to the topics referred to in paragraphs (1)(a) and (b), the procedures established under subsection (1) shall reflect those instructions.
- (3) No pilot shall conduct the take-off or launch of a remotely piloted aircraft unless the procedures referred to in subsection (1) are reviewed before the flight by, and are immediately available to, each crew member.
- (4) No pilot shall operate a remotely piloted aircraft system unless the operation is conducted in accordance with the procedures referred to in subsection (1).

Site Survey

901.27 No pilot shall operate a remotely piloted aircraft system unless, before commencing operations, they determine that the site for take-off, launch, landing or recovery is suitable for the proposed operation by conducting a site survey that takes into account the following factors:

- (a) the boundaries of the area of operation;
- (b) the type of airspace and the applicable regulatory requirements;
- (c) the altitudes and routes to be used on the approach to and departure from the area of operation;
- (d) the proximity of manned aircraft operations;
- (e) the proximity of aerodromes, airports and heliports;
- (f) the location and height of obstacles, including wires, masts, buildings, cell phone towers and wind turbines;
- (g) the predominant weather and environmental conditions for the area of operation; and
- (h) the horizontal distances from persons not involved in the operation

Operations at or in the Vicinity of an Aerodrome, Airport or Heliport

0

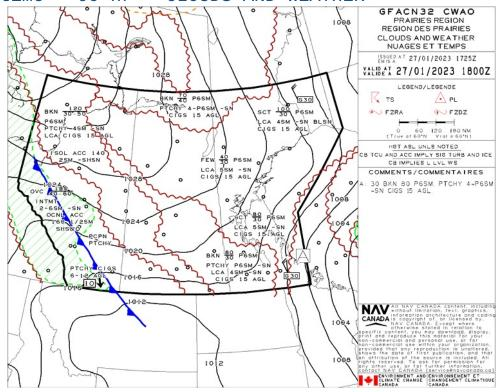
- 901.47 (1) No pilot shall operate a remotely piloted aircraft at or near an aerodrome that is listed in the Canada Flight Supplement or the Water Aerodrome Supplement in a manner that could interfere with an aircraft operating in the established traffic pattern.
- Subject to section 901.73 no pilot shall operate a remotely piloted aircraft at a distance of less than
 - O (a) three nautical miles from the centre of an airport; and
 - O (b) one nautical mile from the centre of a heliport.
- (3) No pilot shall operate a remotely piloted aircraft at a distance of less than three nautical miles from the centre of an aerodrome operated under the authority of the Minister of National Defence unless the operation is conducted in accordance with a special flight operations certificate RPAS issued under section 903 03.

Records

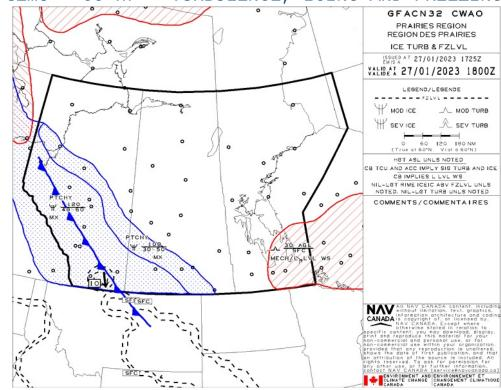
- 901.48 (1) Every owner of a remotely piloted aircraft system shall keep the following records:
 - O (a) a record containing the names of the pilots and other crew members who are involved in each flight and, in respect of the system, the time of each flight or series of flights and
 - (b) a record containing the particulars of any mandatory action and any other maintenance action, modification or repair performed on the system, including
 - (i) the names of the persons who performed them.
 - (ii) the dates they were undertaken,
 - (iii) in the case of a modification, the manufacturer, model and a description of the part or equipment installed to modify the system, and
 - (iv) if applicable any instructions provided to complete the work.
- (2) Every owner of a remotely piloted aircraft system shall ensure that the records referred to in subsection (1) are made available to the Minister on request and are retained for a period of
 - O (a) in the case of the records referred to in paragraph (1)(a), 12 months after the day on which they are created; and
 - O (b) in the case of the records referred to in paragraph (1)(b), 24 months after the day on which they are created.
- (3) Every owner of a remotely piloted aircraft system who transfers ownership of the system to another person shall, at the time of transfer, also deliver to that person all of the records referred to in paragraph (1)(b).



GFA Issue time + 00 hr - CLOUDS AND WEATHER

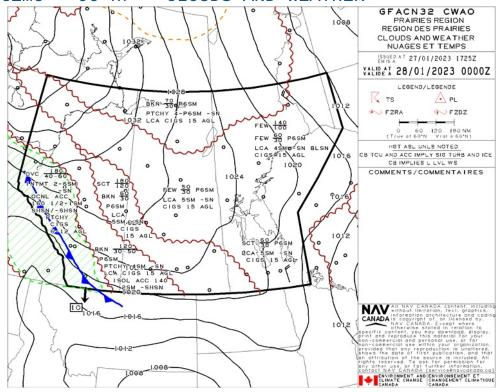


GFA Issue time + 00 hr - TURBULENCE, ICING AND FREEZING LEVEL

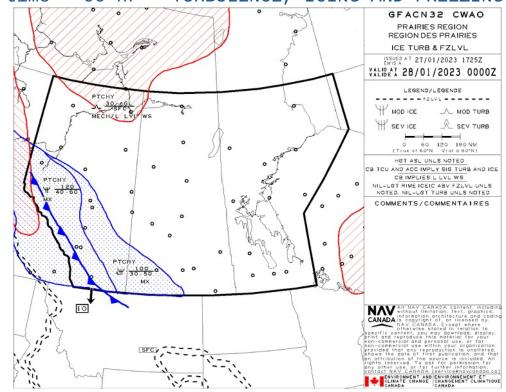




GFA Issue time + 06 hr - CLOUDS AND WEATHER

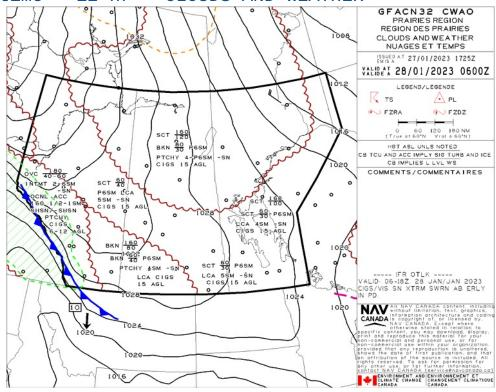


GFA Issue time + 06 hr - TURBULENCE, ICING AND FREEZING LEVEL

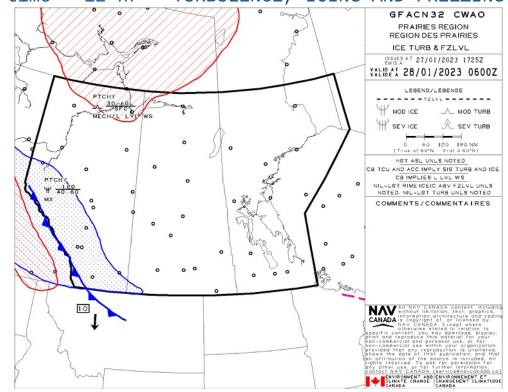




GFA Issue time + 12 hr - CLOUDS AND WEATHER



GFA Issue time + 12 hr - TURBULENCE, ICING AND FREEZING LEVEL





PRINCE ALBERT (GLASS FIELD) - CYPA - Cert

METAR

METAR CYPA 272100Z 02012KT 15SM FEW022 BKN250 M17/M24 A3011 RMK SC1CI6 SC TR SL 36=						
METAR LOCATION CYPA - PRINCE ALBERT (GLASS FIELD)/SK DATE - TIME 27 JANUARY 202 2100 UTC						
WIND 20 TRUE @ 12 KNOTS	VISIBILITY 15 STAT. MILES	RUNWAY VISUAL RANGE				
WEATHER	CLOUDINESS FEW CLOUDS (1/8 - 2/8) 2200 FT BROKEN CLOUDS (5/8 - 7/8) 25000 FT	TEMP / DEWPOINT -17 C / -24 C				
ALTIMETER 30.11 IN HG	RECENT WEATHER	WIND SHEAR				

METAR CYPA 272000Z 36011KT 15SM FEW022 BKN250 M17/M24 A3009						
RMK SC1CI5 SLP228=						
METAR	LOCATION CYPA - PRINCE ALBERT (GLASS FIELD)/SK	DATE - TIME 27 JANUARY 2023 - 2000 UTC				
WIND 360 TRUE @ 11 KNOTS	VISIBILITY 15 STAT. MILES	RUNWAY VISUAL RANGE				
WEATHER	CLOUDINESS FEW CLOUDS (1/8 - 2/8) 2200 FT BROKEN CLOUDS (5/8 - 7/8) 25000 FT	TEMP / DEWPOINT -17 C / -24 C				
ALTIMETER 30.09 IN HG	RECENT WEATHER	WIND SHEAR				

METAR CYPA 271900Z 01012KT 15SM FEW022 BKN250 M17/M22 A3008 RMK SC1CI4 SLP225=						
METAR	DATE - TIME 27 JANUARY 2023 - 1900 UTC					
WIND 10 TRUE @ 12 KNOTS	VISIBILITY 15 STAT. MILES	RUNWAY VISUAL RANGE				
WEATHER	CLOUDINESS FEW CLOUDS (1/8 - 2/8) 2200 FT BROKEN CLOUDS (5/8 - 7/8)	TEMP / DEWPOINT -17 C / -22 C				

	25000 FT	
ALTIMETER 30.08 IN HG	RECENT WEATHER	WIND SHEAR

TAF

TAF CYPA 271840Z 2719/2807 01012KT P6SM BKN025 BKN250 TEMPO 2719/2720 BKN020 BKN250 FM272000 36010KT P6SM FEW020 SCT250 FM280400 30008KT P6SM SCT020 SCT100 RMK NXT FCST BY 280100Z=

FN200400 30000K1 F03N 3C1020 3C1100 KNK NX1 FC31 B1 2001002-								
TAI	F	LOCATION	VALIDITY					
		[UTC]						
		CYPA - PRINCE	ALBERT	27 JAN -				
		(GLASS FIELI	D)/SK	1840 to				
		•	•	28 JAN -				
				0700				
				10.00				
TIMES	WIND	VISIBILITY	WEATHER	CLOUDINESS				
[UTC]	[DEGREES	[STAT. MILES]		[FEET AGL]				
	TRUE]							
			· ·					
27 JAN -				2500 BROKEN				
1900 to	10 @ 12 KNOTS	6+	NIL	25000 BROKEN				
27 JAN -				BROKEN				
2000				DIONEN				
TEMPORARY								
CHANGES				2000 BROKEN				
27 JAN -				25000 BROKEN				
1900 to				BROKEN				
27 JAN -				DRUKEN				
2000								
27 JAN -				2000 FEW				
2000 to	360 @	6+	NIL	25000				
28 JAN -	10 KNOTS	•		SCATTERED				
0400								
28 JAN - 0400 to 300 @				2000				
		6+ NIL	NIL	SCATTERED				
28 JAN - 8 KNOTS		.		10000				
0700				SCATTERED				
		REMARKS						

NOTAM

HUMANITARIAN, SAR, MEDEVAC AND ANY OTHER F T SEEKING AN EXCEPTION TO THIS RESTRICTION MUST RECEIVE AUTH GRANTED AFTER 27 FEB 2022 FM THE MINISTER OF TRANSPORT TO OPERATE IN CANADA'S TERRITORIA AIRSPACE. AFFECTED ACFT WISHING TO OBTAIN SUCH AN AUTH OR C R INTO CANADA'S TERRITORIA AIRSPACE MAY APP Y TO THE MINISTER OF TRANSPORT AT 1-877-992-6853 OR 1-613-992-6853 OR BY EMAI AT

⁽G0033/23 NOTAMR G2417/22
Q) CZXX/QOECH/IV/NB0/E/000/999/5518N09358W999
A) CZWG CZYZ B) 2301111838 C) 2304121800EST
E) A ACFT, REGARD ESS OF THE STATE OF REGISTRY, DIRECT Y OR INDIRECT Y OWNED, CHARTERED, EASED, DPERATED OR OTHERWISE CONTRO ED BY A PERSON CONNECTED WITH EITHER THE RUSSIAN FEDERATION OR OF BE ARUS OR BY A CORPORATION OR ENTITY THAT IS INCORPORATED OR FORMED UNDER THE AWS OF THE RUSSIAN FEDERATION OR BE ARUS, AND A OPERATORS HO DING AN AIR OPERATOR CERTIFICATE (ACC) ISSUED BY RUSSIAN FEDERATION ANDORS BE ARUSIAN AUTHORITIES ARE PROHIBITED TO ENTER, EXIT OR OVERF Y CANADA'S TERRITORIA AIRSPACE (INC UDING F T WITHIN 12NM OF CANADA'S COASTS). EXCEPTIONS PERMITTED FOR ACFT EXPERIENCING INF 1GHT EMERG. EXCEPTIONS PERMITTED FOR ACFT EXPERIENCING INF IGHT EMERG.

AUTH OBTAINED PRIOR TO 27 FEB 2022 FOR ACFT AND OPS SUBJECT TO THIS NOTAM ARE REVOKED.

OPERATIONS.AVIATION(AT)TC.GC.CA.)

(G0091/23 NOTAMN

(G0091/23 NOTAMN
Q) CZWG/QXX W/IV/BO/E/000/999/5000N09150W999
A) CZWG B) 2301272100 C) 2301280300
E) DUE TO REDUCED SYSTEM CAPACITY AND ANTICIPATED TFC DEMANDS, IFR ACFT DEP/ARR CYQK, CYX , CYR , CYHD, AND CYGQ EXPECT
D A UP TO 15MIN AND IFR TRAINING F T NOT AUTH AT THESE AD.
CTC 204-983-8338 FOR INFO.)

(A3602/23 NOTAMR A3599/23 Q) CZW6/QFAXX/TV/NBO/A/0008/999/5313N10540W005 A) CYPA B) 2301271843 C) 2301281843 E) RSC 08/26 10 PCT ICE. 100FT WIDTH. REMAINING WIDTH ICE. CHEMICA RESIDUE PRESENT. PATCHY CONTAMINANT. VA ID JAN 27 1841 - JAN 28

ADDN NON-GRF/TA PA INFO: CRFI 08/26 -16C .44 OBS AT 2301271841.

RMK: TWY TWY A PHA, 202301271834, ICE. PATCHY CONTAMINANT. TWY BRAVO, 202301271833, DRY SNOW ON TOP OF COMPACTED SNOW, 1/4IN. TWY CHAR IE, DE TA, FOXTROT, 202301271833, ICE. S IPPERY CONDITIONS. PATCHY CONTAMINANT. RMK: APN APN APRO PRON I, 202301271832, ICE. PATCHY CONTAMINANT. APN APRON II, 202301271832, DRY SNOW ON TOP OF ICE, 1/4IN. APN APRON III, 202301271834, DRY SNOW, 2IN.)

(J8488/22 NOTAMR J8281/22 Q) CZWG/QFAXX/IV/NBO/A/000/999/5313N10540W005 A) CYPA B) 2212212149 C) 2303141800EST E) AUTO AND PROCEDURES NOT RECOMMENDED DUE TO POSSIB E INTERFERENCE

TO RADA T FROM 5G NETWORK RESU TING IN DEGRADED SYSTEM PERFORMANCE. REPORT ANY SUSPECTED CASES OF INTERFERENCE TO ATC OR TC)



PRINCE ALBERT (FIRE CENTRE) - CAL6 - Reg

NOTAM

(G0033/23 NOTAMR G2417/22

- (G0033/23 NOTAMR G2417/22
 Q) CZXX/QDECH/IV/NBO/E/000/999/5518N09358W999
 A) CZWG CZYZ B) 2390111838 C) 2304121800EST
 E) A ACFT, REGARD ESS OF THE STATE OF REGISTRY, DIRECT Y OR INDIRECT Y OWNED, CHARTERED, EASED, OPERATED OR OTHERWISE CONTRO ED BY A PERSON CONNECTED WITH EITHER THE RUSSIAN FEDERATION OR OF BE ARUS OR BY A CORPORATION OR ENTITY THAT IS INCORPORATED OR FORMED UNDER THE AWS OF THE RUSSIAN FEDERATION OR BE ARUS, AND A OPERATORS HO DING AN AIR OPERATOR CERTIFICATE (AOC) ISSUED BY RUSSIAN FEDERATION AND/OR BE ARUSIAN AUTHORITIES ARE PROHIBITED TO ENTER, EXIT OR OVERF Y CANADA'S TERRITORIA AIRSPACE (INC UDING F T WITHIN 12NM OF CANADA'S COASTS).
 EXCEPTIONS PERMITTED FOR ACFT EXPERIENCING INF IGHT EMERG.
- AUTH OBTAINED PRIOR TO 27 FEB 2022 FOR ACFT AND OPS SUBJECT TO THIS NOTAM ARE REVOKED.

HUMANITARIAN, SAR, MEDEVAC AND ANY OTHER F T SEEKING AN EXCEPTION TO THIS RESTRICTION MUST RECEIVE AUTH GRANTED AFTER 27 FEB 2022
FM THE MINISTER OF TRANSPORT TO OPERATE IN CANADA'S TERRITORIA
AIRSPACE. AFFECTED ACFT WISHING TO OBTAIN SUCH AN AUTH OR C R INTO CANADA'S TERRITORIA AIRSPACE MAY APP Y TO THE MINISTER OF TRANSPORT AT 1-877-992-6853 OR 1-613-992-6853 OR BY EMAI AT OPERATIONS.AVIATION(AT)TC.GC.CA.)

(G0091/23 NOTAMN

- (G00917/23 NOIAMN
 Q) CZWG/QXX W/IV/BO/E/000/999/5000N09150W999
 A) CZWG B) 2301272100 C) 2301280300
 E) DUE TO REDUCED SYSTEM CAPACITY AND ANTICIPATED TFC DEMANDS, IFR ACFT DEP/ARR CYVGK, CYX, CYR, CYHD, AND CYGQ EXPECT
 D A UP TO 15MIN AND IFR TRAINING F T NOT AUTH AT THESE AD. CTC 204-983-8338 FOR INFO.)

(J8488/22 NOTAMR J8281/22

- Q) CZWG/QFAXX/IV/NBO/A/000/999/5313N10540W005
- A) CYPA B) 2212212149 C) 2303141800EST E) AUTO AND PROCEDURES NOT RECOMMENDED DUE TO POSSIB E INTERFERENCE TO RADA T FROM 5G NETWORK RESU TING IN DEGRADED SYSTEM PERFORMANCE. REPORT ANY SUSPECTED CASES OF INTERFERENCE TO ATC OR



BIRCH HILLS - CJD3 - Reg

NOTAM

(G0033/23 NOTAMR G2417/22

- (G0033/23 NOTAMR G2417/22
 Q) CZXX/QDECH/IV/NBO/E/000/999/5518N09358W999
 A) CZWG CZYZ B) 230111838 C) 2304121800EST
 E) A ACFT, REGARD ESS OF THE STATE OF REGISTRY, DIRECT Y OR INDIRECT Y OWNED, CHARTERED, EASED, OPERATED OR OTHERWISE CONTRO ED BY A PERSON CONNECTED WITH EITHER THE RUSSIAN FEDERATION OR OF BE ARUS OR BY A CORPORATION OR ENTITY THAT IS INCORPORATED OR FORMED UNDER THE AWS OF THE RUSSIAN FEDERATION OR BE ARUS, AND A OPERATORS HO DING AN AIR OPERATOR CERTIFICATE (AOC) ISSUED BY RUSSIAN FEDERATION AND/OR BE ARUSIAN AUTHORITIES ARE PROHIBITED TO ENTER, EXIT OR OVERF Y CANADA'S TERRITORIA AIRSPACE (INC UDING F T WITHIN 12NM OF CANADA'S COASTS).
 EXCEPTIONS PERMITTED FOR ACFT EXPERIENCING INF IGHT EMERG.
- AUTH OBTAINED PRIOR TO 27 FEB 2022 FOR ACFT AND OPS SUBJECT TO THIS NOTAM ARE REVOKED.

HUMANITARIAN, SAR, MEDEVAC AND ANY OTHER F T SEEKING AN EXCEPTION HUMANITAKLAN, SAK, MEDEVAC AND ANY OTHEK F I SEEKING AN EXCEPTI TO THIS RESTRICTION MUST RECEIVE AUTH GRANTED AFTER 27 FEB 2022 FM THE MINISTER OF TRANSPORT TO OPERATE IN CANADA'S TERRITORIA AIRSPACE. AFFECTED ACFT WISHING TO OBTAIN SUCH AN AUTH OR C R INTO CANADA'S TERRITORIA AIRSPACE MAY APP Y TO THE MINISTER OF TRANSPORT AT 1-877-992-6853 OR 1-613-992-6853 OR BY EMAI AT OPERATIONS.AVIATION(AT)TC.GC.CA.)

(G0091/23 NOTAMN

- (G00917/23 NOIAMN
 Q) CZWG/QXX W/IV/BO/E/000/999/5000N09150W999
 A) CZWG B) 2301272100 C) 2301280300
 E) DUE TO REDUCED SYSTEM CAPACITY AND ANTICIPATED TFC DEMANDS, IFR ACFT DEP/ARR CYVGK, CYX, CYR, CYHD, AND CYGQ EXPECT
 D A UP TO 15MIN AND IFR TRAINING F T NOT AUTH AT THESE AD.
- CTC 204-983-8338 FOR INFO.)



NOTAM

Flight Plan & Site Survey

PRINCE ALBERT (VICTORIA HOSP) - CPV3 - Cert

(G0033/23 NOTAMR G2417/22

- (G0033/23 NOTAMR G2417/22
 Q) CZXX/QDECH/IV/NBO/E/000/999/5518N09358W999
 A) CZWG CZYZ B) 2390111838 C) 2304121800EST
 E) A ACFT, REGARD ESS OF THE STATE OF REGISTRY, DIRECT Y OR INDIRECT Y OWNED, CHARTERED, EASED, OPERATED OR OTHERWISE CONTRO ED BY A PERSON CONNECTED WITH EITHER THE RUSSIAN FEDERATION OR OF BE ARUS OR BY A CORPORATION OR ENTITY THAT IS INCORPORATED OR FORMED UNDER THE AWS OF THE RUSSIAN FEDERATION OR BE ARUS, AND A OPERATORS HO DING AN AIR OPERATOR CERTIFICATE (AOC) ISSUED BY RUSSIAN FEDERATION AND/OR BE ARUSIAN AUTHORITIES ARE PROHIBITED TO ENTER, EXIT OR OVERF Y CANADA'S TERRITORIA AIRSPACE (INC UDING F T WITHIN 12NM OF CANADA'S COASTS).
 EXCEPTIONS PERMITTED FOR ACFT EXPERIENCING INF IGHT EMERG.
- AUTH OBTAINED PRIOR TO 27 FEB 2022 FOR ACFT AND OPS SUBJECT TO THIS NOTAM ARE REVOKED.

HUMANITARIAN, SAR, MEDEVAC AND ANY OTHER F T SEEKING AN EXCEPTION TO THIS RESTRICTION MUST RECEIVE AUTH GRANTED AFTER 27 FEB 2022
FM THE MINISTER OF TRANSPORT TO OPERATE IN CANADA'S TERRITORIA
AIRSPACE. AFFECTED ACFT WISHING TO OBTAIN SUCH AN AUTH OR C R INTO CANADA'S TERRITORIA AIRSPACE MAY APP Y TO THE MINISTER OF TRANSPORT AT 1-877-992-6853 OR 1-613-992-6853 OR BY EMAI AT OPERATIONS.AVIATION(AT)TC.GC.CA.)

(G0091/23 NOTAMN

- (G00917/23 NOIAMN
 Q) CZWG/QXX W/IV/BO/E/000/999/5000N09150W999
 A) CZWG B) 2301272100 C) 2301280300
 E) DUE TO REDUCED SYSTEM CAPACITY AND ANTICIPATED TFC DEMANDS, IFR ACFT DEP/ARR CYVGK, CYX, CYR, CYHD, AND CYGQ EXPECT
 D A UP TO 15MIN AND IFR TRAINING F T NOT AUTH AT THESE AD. CTC 204-983-8338 FOR INFO.)

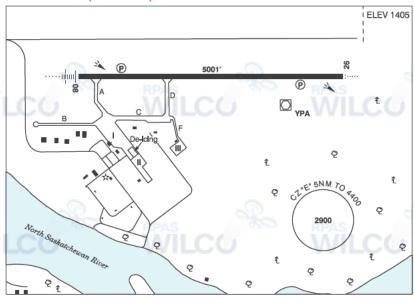
(J8488/22 NOTAMR J8281/22

- Q) CZWG/QFAXX/IV/NBO/A/000/999/5313N10540W005
- A) CYPA B) 2212212149 C) 2303141800EST E) AUTO AND PROCEDURES NOT RECOMMENDED DUE TO POSSIB E INTERFERENCE TO RADA T FROM 5G NETWORK RESU TING IN DEGRADED SYSTEM PERFORMANCE. REPORT ANY SUSPECTED CASES OF INTERFERENCE TO ATC OR

REF

PRINCE ALBERT (GLASS FIELD) SK

CYPA



N53 13 05 W105 40 23 1NE 10°E (2012) UTC-6 Elev 1405' A5015 LO2 HI3

١		CAP
ı	OPR	City 306-953-4900 12-02Z Mon-Fri May 1- Oct 31, 11-02Z Mon-Fri Nov 1-Apr 30 exc hols Cert Ldg fees
	PF	A-1,2,3 avbl H24 7 avbl 12-02Z C-4,5,6
	FLT PLN FIC WX	Edmonton 866-WXBRIEF (Toll free within Canada) or 866-541-4102 (Toll free within Canada & USA) METAR H24. TAF H24, issue times: 01, 07, 13, 19Z.
1	SERVICES FUEL S PVT ADV	Call out chg may be levied for one or more svcs JA-1 4,5,6 Snowbird Aviation Services LP 129.45 306-764-4931 or 306-961-4640 15-24Z Mon-Fri
	RWY DATA RWY CERT TWY CERT TWY APRON RCR	Rwy 08(080°)/26(260°) 5001x148 ASPH Rwy 08 RVR 1200(1/4sm)/26 RVR 1200(1/4sm) AGN IIIB Twy: B, F AGN II Twy: C, D AGN IIIA Twy B, F no vehicle control. Twy F day use only. Apron I prkg rstd for sked tfc only. Apron III cable tie-down area. Opr 11-02Z Mon-Fri Nov 1-Apr 30 Itd win maint Sat, Sun & hols; O/T 2hr PN cost recovery. CRFI, PLR/PCN.
ĺ	LIGHTING	08-AN(TE HI) P2, 26-AO(TE HI) P2 ARCAL-122.3 type K when FSS clsd.

PRINCE ALE	ERT	(GLASS	FIELD)	SK	(Cont'd

СОММ	
RADIO	122.3 (V) (emerg only 306-765-8801)
RCO	Edmonton rdo 123.475 (FISE) 126.7 (bcst)
MF	rdo 122.3 5NM 4400 ASL (CAR 602.98)
ARR	Winnipeg Ctr 133.9
DEP	Winnipeg Ctr 133.9
NAV	BDAS BDAS
NDB	PRINCE ALBERT PA 347 (L) N53 13 05 W105 47 43
VOR/DME	PRINCE ALBERT YPA 113.0 Ch 77 N53 12 59 W105 40 00 (1414')
ILS	IPA 110 3 (Rwy 08) RVR LOC reliable only within 10° either side of centreline.
PRO	Reduced Visibility Procedures (RVR less than 2600 to 1200 ft): See CAP Rgt hand circuits Rwy 26 (CAR 602.96).

























PRINCE ALBERT (FIRE CENTRE) SK (Heli)

CAL6

THITTOLITEE	ZETT (FIRE OEITTRE) OIT (FIOII)	_									JAL-0
REF	N53 13 43 W105 45 21 1.8NNW 10°E (2016) UTC-6 Elev 1476' A5015	1		Q NCE A	LBER		2	ő ő	+	9	1476 ହ
OPR	Saskatchewan Ministry of Environment Wildfire Management 306-953-3409 Fax 306-953-3413 Reg PPR			RAN(GE Q	1	6	Q	X	Š S	ō ō
PF	B-1 C-2,3,4,5,6		101		Q		(H))		1×	1
FLT PLN FIC	Edmonton 866-WXBRIEF (Toll free within Canada) or 866-541-4102 (Toll free within Canada & USA)		Q	ر ۱ ۱ ۰ ۰ ۰ ۰ ۰ ۰ ۰ ۰ ۰ ۰ ۰ ۰ ۰ ۰ ۰ ۰ ۰	_//	000	Q	Q			. Ó
SERVICES PVT ADV	Fire Control 163.41 FM	3			/-			و • •	• •	IJ	Ó Ó
HELI DATA RCR	295' x 410' asphalt/concrete Opr No win maint										
COMM	rdo 122.3 5NM centered on Prince Alb (CAR 602.98)	ert	(Gla	ass F	ield)	A/E	3NI	МΕ	4400	ASL	,



















CJD3

DIKUT TILL	5 SK	CJD3
REF	N52 59 27 W105 26 41 Adj NW 10°E (2015) UTC-6 Elev 1500' A5015	- ELEV 1500
OPR	Town 306-749-2232 Fax 306-749-2545 Reg	2660' N 3100
PF	B-1 C-2,4,5	
FLT PLN FIC	Edmonton 866-WXBRIEF (Toll free within Canada) or 866-541-4102 (Toll free within Canada & USA)	elevator elevator
SERVICES FUEL OIL	100LL 306-749-2287/2742/2913 MG-1 All	
RWY DATA RCR	Rwy 09(090°)/27(270°) 2660x75 ASPH Rwy 17(170°)/35(350°) 1800x75 TURF 306-749-2287/2742 Ltd win maint	£ 6
LIGHTING	09-(TE LO), 27-(TE LO) ARCAL-123	3.2 type J
COMM	tfc 123.2 5NM 4500 ASL	VVILCO
CAUTION	Extv glider ops within 10NM of A/D. Lgtd	d twr 1875 ASL (365 AGL) 3.6NM N of A/D.













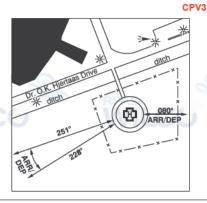






PRINCE ALBERT (VICTORIA HOSP) SK (Heli)





REF	N53 11 26 W105 47 01 1.3SW 10°E (2016) UTC-6 Elev 1515' A5015			
OPR	Victoria Hospital 306-765-8702 Cert NVIS OPS AUTH PPR			
PF	A-1,2,4 C-3,5,6,7,8			
FLT PLN FIC	Edmonton 866-WXBRIEF (Toll free within Canada) or 866-541-4102 (Toll free within Canada & USA)			
HELI DATA RCR	FATO/TLOF 82' dia ASPH Safety Area 109' dia Max heli overall length 54.7' Opr			
COMM	rdo 122.3 5NM centered on Prince Albert (Glass Field) A/D 4.2NM ENE 4400 ASL (CAR 602.98)			
PRO	Arr/dep 080° fr heli, slope 16% (H2), day use only. Arr/dep 228° to 241° fr heli, slope 16% (H2), day use only. NVIS rqrd for night use, all fit paths (CAR 602.96).			
CAUTION	Day-marked with obst lights lamp posts N and S of heli. Unmarked p-lines 50 AGL aprx 607' E fr heli. Marked comm box aprx 100' NW fr heli			





